

Update from PECO Energy

PECO reports that they have encountered rock during the installation of the new gas main on Darby Road, resulting in delays to the project.

PECO expects to reopen Darby Road, Coopertown Road and Landover Road in mid- to late October, with final restoration to occur at a later date.

Because Darby Road, Coopertown Road and Landover Road are all State Roads, the Township has no jurisdiction over the closures. PECO is working under a PennDOT Highway Occupancy Permit.

For additional information about this PECO project, please call PECO's contractor, Kurt Tuttle, General Foreman at ULS Corporation: 215-498-4544.

## PECO Energy to Close Darby Road 24/7 for Natural Gas Main Installation

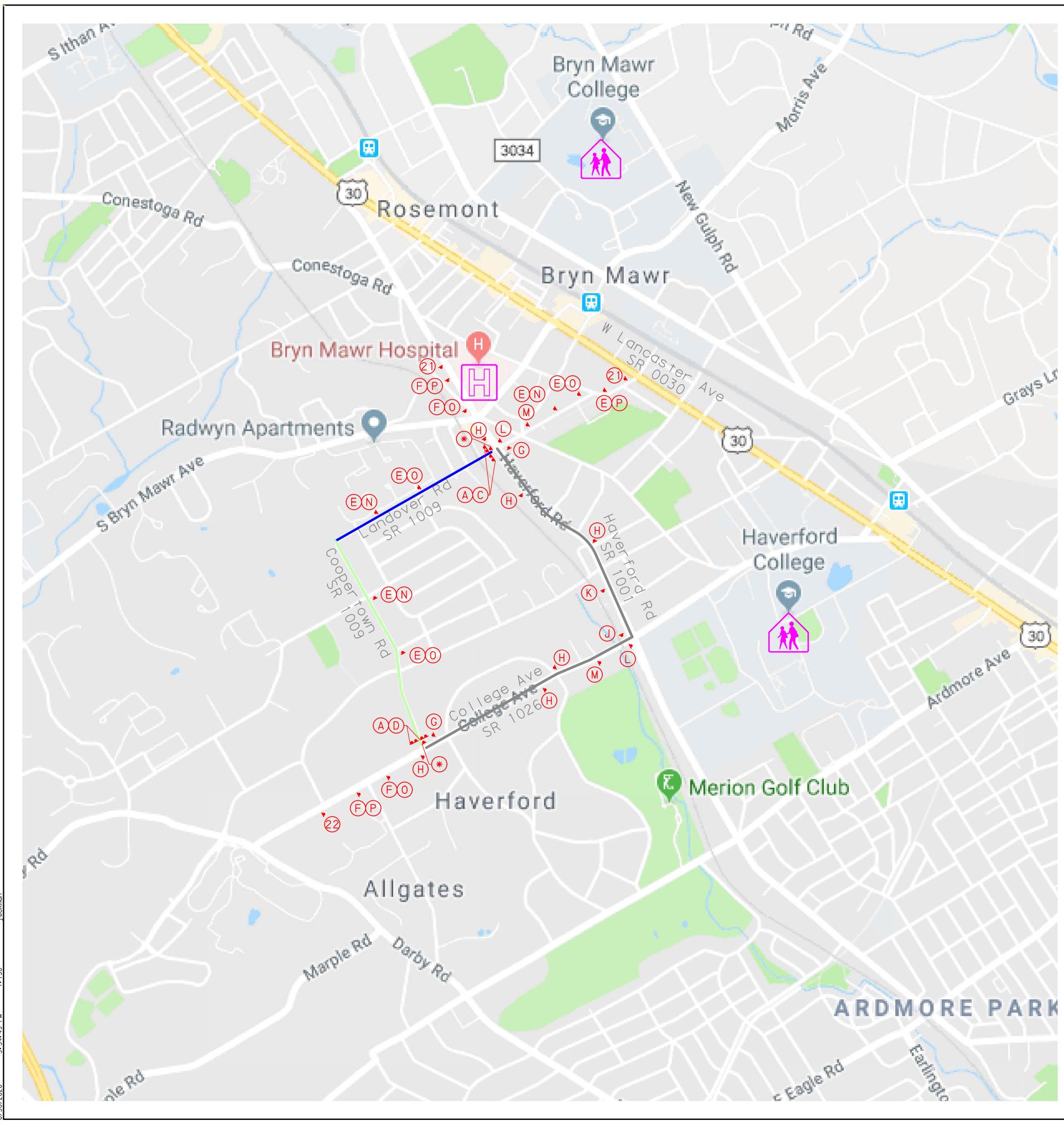
As noted during Monday evening's meeting of the Board of Commissioners, PECO Energy has informed the Township that they plan to close Darby Road between College Avenue and Route 320 (Sproul Road) beginning on or about June 28th, for the installation of a new gas main.

Because Darby Road is a State Road, the Township has no jurisdiction over the closure. PECO will perform this work under a PennDOT Highway Occupancy Permit.

PECO will maintain local access up to the work zone, but Darby Road will be closed to through-traffic 24/7 until sometime in September. The Township's police, fire and EMS providers will work closely with neighboring municipalities to ensure the least possible impact on response times.

As part of the same project, PECO plans to close Coopertown and Landover Roads during daytime hours Monday through Saturday beginning on or about June 28th. As with the Darby Road closure, Coopertown and Landover Roads are State Roads and PECO will perform this work under a PennDOT Highway Occupancy Permit. PECO will maintain access for emergency vehicles, trash and recycling, postal services and local residents. PECO indicates that the Coopertown and Landover portion of work will be complete in early Spring 2022.

The PennDOT detour plan for both projects will be College Avenue, Haverford Road, Bryn Mawr Avenue and Sproul Road. See attached.



LEGEND					
SEGMENT NAME STAT		STATE/LOCAL	DURATION		
17	Landover1	1009	89 DAYS		
18	Cooper town1	1009	110 DAYS		


NOTE:

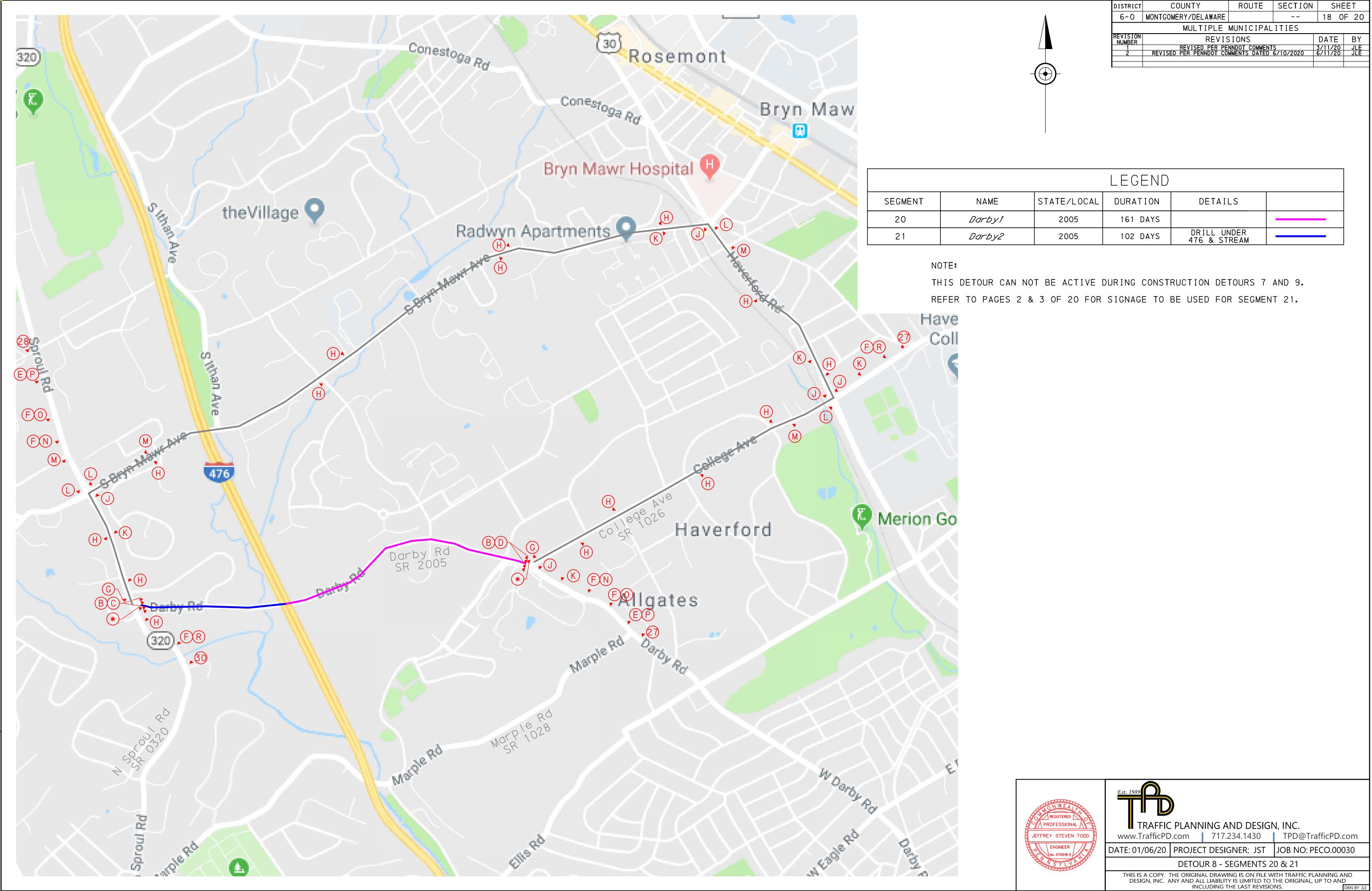
-@	

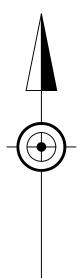
DISTRICT	COUNTY	ROUTE	SECTION	SHEET	
6-0	MONTGOMERY/DELAWARE			16 0	F 20
MULTIPLE MUNICIPALITIES					
REVISION NUMBER				DATE	ΒY
1	1 REVISED PER PENNDOT COMMENTS			3/11/20	JLE
2	REVISED PER PENNDOT COMMENTS DATED 6/10/2020			6/11/20	JLE

THIS DETOUR CAN NOT BE ACTIVE DURING CONSTRUCTION DETOUR 7.

REFER TO PAGES 2 & 3 OF 20 FOR SIGNAGE TO BE USED FOR SEGMENT 18.







DISTRICT	COUNTY	ROUTE	SECTION	SHE	ET	
6-0	MONTGOMERY/DELAWARE			18 0	F 20	
MULTIPLE MUNICIPALITIES						
REVISION NUMBER				DATE	ΒY	
1	1 REVISED PER PENNDOT COMMENTS			3/11/20	JLE	
2	REVISED PER PENNDOT COMMENTS DATED 6/10/2020 6/11			6/11/20	JLE	

LEGEND					
	STATE/LOCAL	DURATION	DETAILS		
	2005	161 DAYS			
	2005	102 DAYS	DRILL UNDER 476 & STREAM		